







#### **LAND POLICY INITIATIVE**

# Monitoring and Evaluation of Land in Africa (MELA) Project

Hosaena Ghebru (PhD)
International Food Policy Research Institute

Malawi National Land Symposium 10 May 2017 Lilongwe, Malawi

### AU Declaration on Land: overview

- African Heads of State and Governments commit to:
  - Prioritize land policy development and implementation
  - Develop appropriate institutional framework for land policy
  - Allocate adequate budgetary resources for land policy
  - Ensure equitable access to land for all land users
  - Strengthen women's land rights
- AU Member States called to:
  - Review their land sector and develop comprehensive land policy
  - Build adequate capacity (human, institutional, financial) in support of land policy development/ implementation
  - Make use of the F&G to guide their efforts toward national land policy development/ implementation
- To back this political commitment for land policy, F&G serves as a continental tool to guide national efforts

# The Land Policy Initiative and M&E

- LPI Strategic Objective #8: enhance M&E in support of land policy
  - Develop and implement M&E Framework with indicators for M&E
  - Conduct Pilots on M&E
  - Report periodically to the AUC summit
- Importance of M&E of land policy (F&G):
  - Learn from past successes /failures, share good practices;
  - Make timely re-adjustments to policy processes and take appropriate measures to ensure the effectiveness/efficiency of the land policy;
  - Improve the quality of knowledge and building capacities for land policy
  - Secure and consolidate the participation and commitment of stakeholders and development partners;
  - Enable governments to manage emerging issues/priority settings

# LPI - Malawi engagement & MELA

- Within CAADP agenda, LPI supporting Malawi government on mainstreaming land policy and governance issues in NAIP
- Review of first NAIP shows that land issues treated entirely under Pillar 3 (sustainable land and water management)
- However, land issues were relevant and to success of other pillars: food security and risk management & Market development
- MELA ensures that this process is conducted in a more systematic (not ad hoc) manner
- MELA-Malawi also serves as a pilot/benchmark study to monitor the implementation of the new Malawi land laws

# MELA Project

- Focus on land governance
  - Tracking implementation of the AU Declaration on Land
- 2 year partnership project between AUC/UNECA/AfDB LPI and IFPRI
- January 2017 December 2018
- To be piloted in 10 selected African countries
- Proposed 9 outcome 32 core and 7 custom performance indicators
- Major outcomes of the project include:
  - Enhanced knowledge in land policy development and implementation processes
  - Improved and sustained capacity in tracking policy development and implementation

# MELA Project Objectives

- Develop a comprehensive baseline database that will form the basis for future tracking of progress in implementing the AU Declaration on land in Africa
- Track progress made in policy development and implementation over the past seven years
- Document and disseminate best practices in policy development and implementation to inform policy processes across the continent
- Build and sustain the capacity of member states to ensure regular tracking and periodic reporting of progress made in land policy development and implementation in Africa

# Pilot country selection criteria

- Strong political commitment
- Regional balance
- On-going land policy reforms
- On-going LPI engagement at country level
- Data availability
- Stages of land policy development
- Other criteria (Presence of strong partnerships; stability, etc)

### Selection of Pilot Countries

- 10 countries chosen to pilot the project
  - OWest Africa: Cote D'Ivoire, Niger, Nigeria
  - ○Central Africa: DRC
  - East Africa: Rwanda, Tanzania, Uganda
  - Southern Africa: Madagascar, Malawi, Zambia
- Using similar selection criteria, the scale-up phase to consider countries such as:
  - Burkina Faso, Cameroon, Ethiopia, Ghana, Kenya, Liberia,
     Mauritania, Morocco, Mozambique, Senegal, South
     Africa

# The MELA process

# Project phases – country milestones

### PHASE - 1: PREPARATORY

- 1 Identify/recruit/contracting coordinators
  - 2 Solidify country buy-in
    - 3 Scoping study: review and analyze relevant doc
      - 4 Identify and engage stakeholders
        - 5 Contextualize & propose indicators, proxies and data sources

### PHASE - 2: INCEPTION

- 1 Inception report
  - 2 Inception workshop (validate indicators & implementation plan)
    - 3 Revise indicators/proxies & adjust implementation plan

#### **PHASE - 3. DATA COLLECTION**

- 1 Guidelines for data collection (adminstrative and survey based) and data collection mar
  - 2 Enumerator/data collectors/compilors training workshop
    - 3 Collect data
      - 4 Develop database on land issues

# Project phases (cont...)

#### PHASE - 4: COUNTRY REPORT

- 1 Develop data analysis guidelines and annotated report outline
  - 2 Prepare draft country reports
    - 3 Validate country reports
      - 4 Review and Finalize the country reports

### PHASE - 5: SYNTHESIS REPORT & BEST-PRACTICE

- 1 Draft Synthesis report & best-practice note
  - 2 Validate synthesis report/best-practice note
    - 3 Review synthesis report/best-practice note
      - 4 Finalize (translate, edit and publish) synthesis report/best-practice note

#### **PHASE - 6: TRAINING MANUALS**

- 1 Draft Concept note/Terms of Reference gaps identified
  - 2 Solidify buy-in from NELGA country node for CapDev activity
    - 3 Prepare draft training module
      - 4 Validate the training module

Overall project implementation plan		2017								2018							
	<b>-</b>	Q-:	1	Q	-2	_	3	Q-	4	Q	-1	(	2-2	_	(-3	Q-4	1
PHASE - 1: PREPARATORY	Г	П	П	Т	П	П	П	Т	П	Т	П	П	Т	П	Τ	П	
1 Identify/recruit/contracting coordinators	Т	П							П	H	П	П	$\top$	Ħ	T	П	
2 Solidify country buy-in/country-buy	Г	П				П		П	П	П	Т	П	T	Ħ	T	П	
3 Scoping study: review and analyze relevant documents	П	П	П						П	П	T	П	T	П	T	П	
4 Identify and engage stakeholders														П			
Contextualize & propose indicators, proxies and data sources										П		П	$\perp$	$\square$			
PHASE - 2: INCEPTION						Ш						Ш		П			
1 Inception report		П								П		П		П			
2 Inception workshop (validate indicators & implementation plan)											П			П		$\prod$	
Revise indicators/proxies & adjust implementation plan																	
PHASE - 3. DATA COLLECTION																	
1 Guidelines for data collection (adminstrative and survey based) and data collection manual	Г	П	П									П	$\top$	Ħ	T	П	
2 Enumerator/data collectors/compilors training workshop	Г	П	П									П		П	T	П	
3 Collect data	П	П		П	П									П		$\prod$	
4 Develop database on land issues																	
PHASE - 4: COUNTRY REPORTS											П			П			
1 Develop data analysis guidelines and annotated report outline		П															
2 Prepare draft country reports																	
3 Validate country reports																	
4 Review and Finalize the country reports		Ш		Ц	Ц	Щ	Ц	Ш									
PHASE - 5: SYNTHESIS REPORT & BEST-PRACTICE						П				П	П						
1 Draft Synthesis report & best-practice note																	
2 Validate synthesis report/best-practice note																	
Review synthesis report/best-practice note																	
4 Finalize (translate, edit and publish) synthesis report/best-practice note	L	Ц	Ц	Ц	Ц	Ш	Ц	Ш	Ц	Ш	$\perp$	Ц		Ц			
PHASE - 6: TRAINING MANUALS						Ш					П	П		П			
1 Draft Concept note/Terms of Reference - gaps identified																	
2 Solidify buy-in from NELGA country node for CapDev activity																	
3 Prepare draft training module																	
4 Validate the training module																	

### MELA Result Framework

### **GOAL: Improved Land governance in Africa**

#### **Results Area 1**

Enabling legal and institution framework

#### **Results Area 2**

Effective & efficient implementation of land management and Administration

#### **Results Area 3**

Equitable access to land for all users

#### **Results Area 4**

Strengthened land tenure for women

### **GOAL: Improved Land governance in Africa**

#### **Results Area 1**

Enabling legal and institution framework

Prioritize, initiate and lead land policy development and implementation
 Support the emergence of the institutional policy

#### Results Area 2

Effective & efficient implementation of land management and Administration

Allocate adequate budgetary resources

#### **Results Area 3**

Equitable access to land for all users

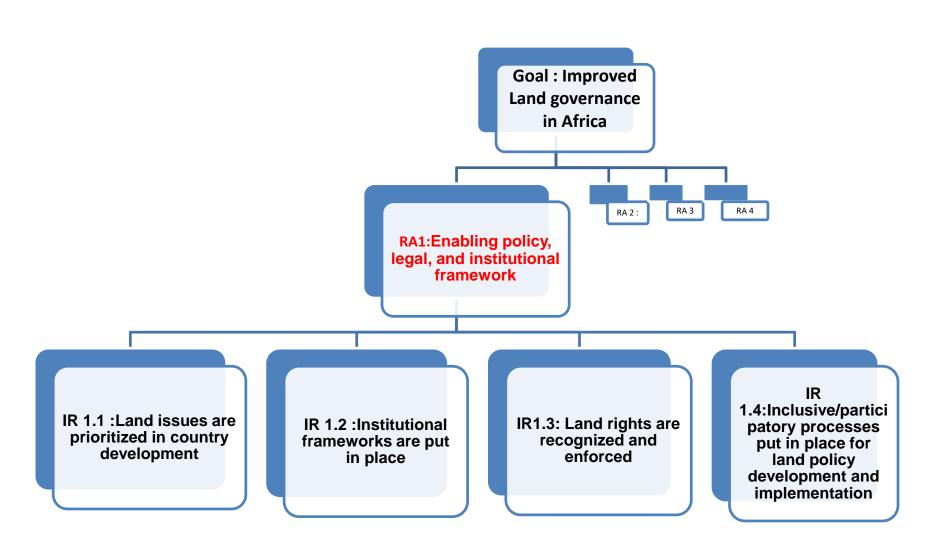
Strengthen security of land tenure for women

Ensure that land laws provide for equitable access to land and related resources among all land users including the youth and other landless and vulnerable groups such as displaced persons

#### **Results Area 4**

Strengthened land tenure for women

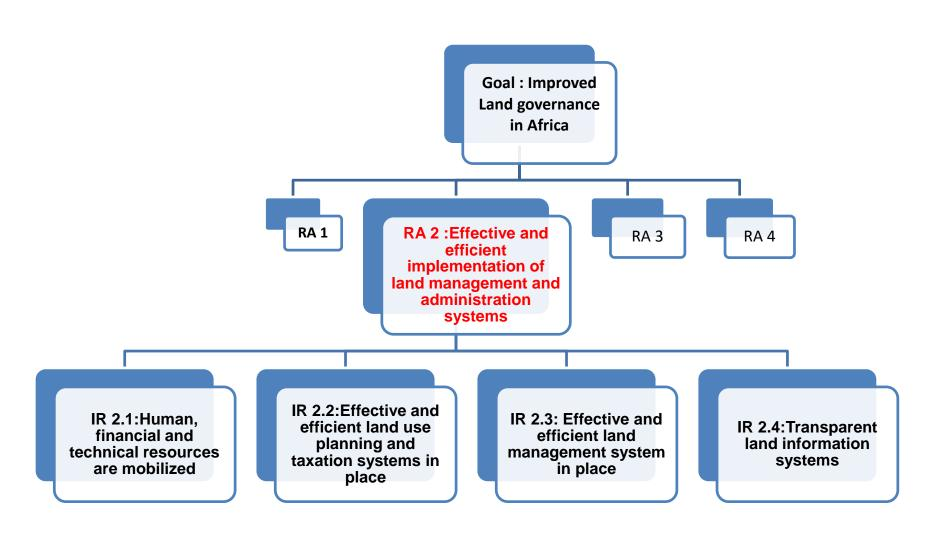
### RA 1: Enabling legal and institutional framework



### Performance indicators for RA 1

Goal	
	1. Percentage of adults with perceived tenure security
	2. Percentage of adults with legally-recognized documentation
RA 1 : Enabling policy, legal ar	nd Institutional framework
	11: Percentage of adults with knowledge of land laws, rights and procedures
IR 1.1 Land issues are prioritize	ed/streamlined in country development agendas
	111: Existence and development of national land policy and law
	112: Extent to which land governance is streamlined in the national agenda
IR 1.2: Institutional frameworks	are put in place
	121: Existence of dedicated public Land Governance Institutions (LGI)
	122: Clear distinction and coordination of roles and responsibilities of LGIs
IR 1.3: Land rights are recognize	zed and enforced
	131: Legal recognition of individual and collective land rights - including customary land rights
	132: Existence of a formal system to prevent arbitrary eviction or infringement of legitimate tenure rights
IR 1.4: Participatory processes	put in place for land policy development and implementation
	141: Extent to which the land policy/legislation process is transparent and inclusive
	142: Existence of regular and public reports indicating progress in policy implementation
	143: Existence of a functional national multistakeholder platform (CSOs) on land policy and governance

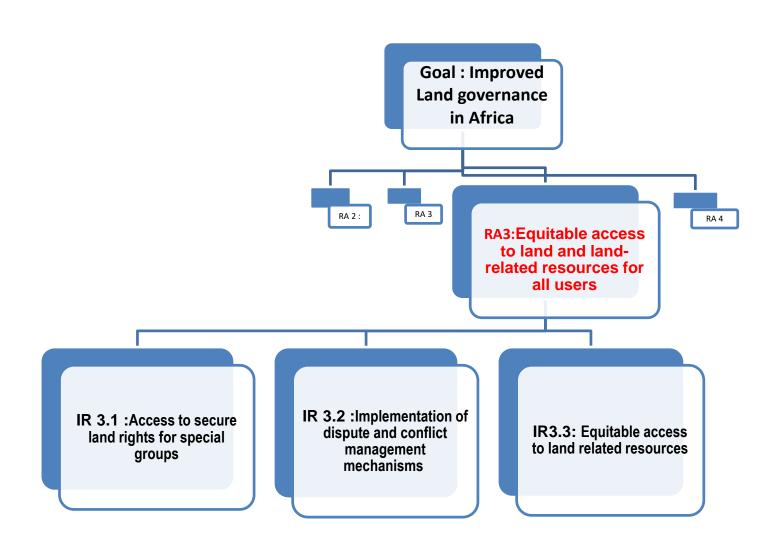
# RA 2: Effective and efficient implementation of land management and administration systems



### Performance indicators for RA 2

1 6110111	idirec indicators for KA Z
RA 2: Effective 8	efficient implementation of land managem
IR 2.1: Human, financial, and	technical resources are mobilized
	211: Budget resources allocated to land sector (after mapping the LGIs)
	212: Institutional framework and budgetary resources for monitoring land policy development and implementation processes
IR 2.2: Effective land use pla	nning, valuation and taxation system
	221: Extent of development of land use planning
	222: Existence of a transparent land/property valuation system
	223: Existence of a transparent land taxation system
IR 2.3: Transparent and effect	ctive land transfer system in place
	231: Existence of an accessible, effective and efficient system for land transfers
	232: % of LSLBIs that have been done as per the guidelines in the national policy paper (or Nairobi declaration)
	233: Existence of a transparent and land expropriation system with prompt and adequate compensation
	234: % of compulsory acquisitions that have been done as per the national
	guidelines
IR 2.4: Comprehensive land	information systems in place
	241: Extent to which land registry/database is accessible and searchable
	242: Extent to which land registry/database is up-to-date

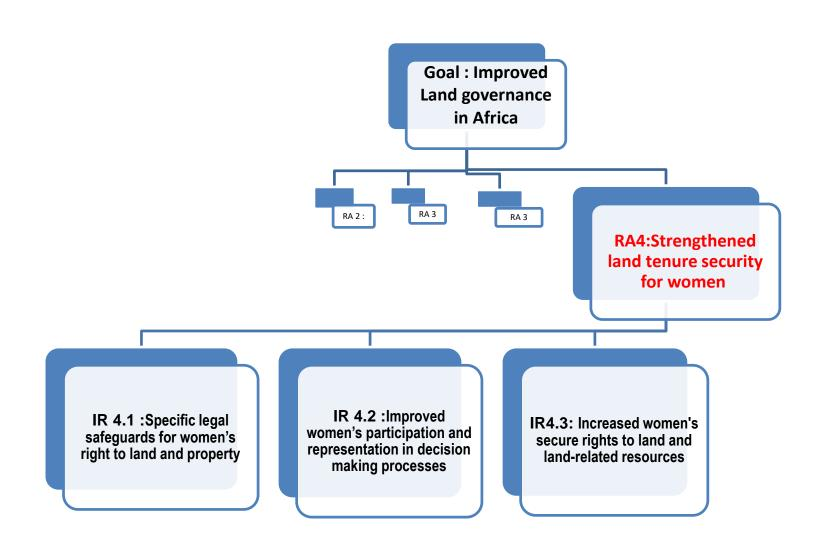
# RA 3: Equitable access to land and land-related resources for all users



### Performance indicators for RA 3

RA 3 : Equitable acc	cess to land and land related resources for all users		
	31: Proportion of local communities with legally documented rights to land		
	32: Proportion of socially-disadvantaged and indigenous ethnic groups with		
	legally documented rights to land		
IR 3.1: Access to secure land	d rights for special groups		
	311: Existence of a provision/process of recognized land access for refugees and displaced persons		
	312: Recognized land rights for socially-disadvantaged and indigenous ethnic groups		
	313: Existence of a clear pathway (formal/informal) of access to land for youth		
IR 3.2: Implementation of dis	pute and conflict management mechanisms		
	321: Access to legally-recognized land dispute settlement institutions (formal or informal)		
	,		
	,		
IR 3.3: Equitable access to la	informal)		
IR 3.3: Equitable access to la	informal)		
IR 3.3: Equitable access to la	informal) and related resources		
IR 3.3: Equitable access to la	informal)  and related resources  331: (Formal/informal) recognition of various land users' rights over different land-		

# RA 3: Equitable access to land and land-related resources for all users



## Performance indicators for RA 4

RA 4: Strengthened land tenure security for women					
41: Percentage of women with legally recognized	land rights				
42: Percentage of women with perceived tenure s	ecurity				
43: % of total documented land area that is docur women:	nented to				
44: Percentage of women with knowledge of land procedures	laws and				
IR 4.1: Specific legal safeguards for women's right to land and property					
411: Provision of explicit and specific safeguards for value and property laws	vomen in land				
412: % of land dispute cases deferred to higher dispute re institutions – women versus aggregate	esolution				
IR 4.2: Improved women's participation and representation in	decision making processes				
421: % of women in governing bodies of selected LGIs	422: Coverage of programs to ensure women's knowledge of their legally recognized land and property rights				
IR 4.3: Increased women's secure rights to land and land-related resources					
431: (Formal/informal) recognition of women land users' r different land-based resources (forest, mining, etc.)	432 : Existence of programs to sensitize enforcement agents				
433: Extent of women's participation in forest/mining land changes in those plans	use plans and and communities on women's rights to land and property				

### **Thank You!!**



