A Brief Overview of Indiana Water Management Programs and Regulations



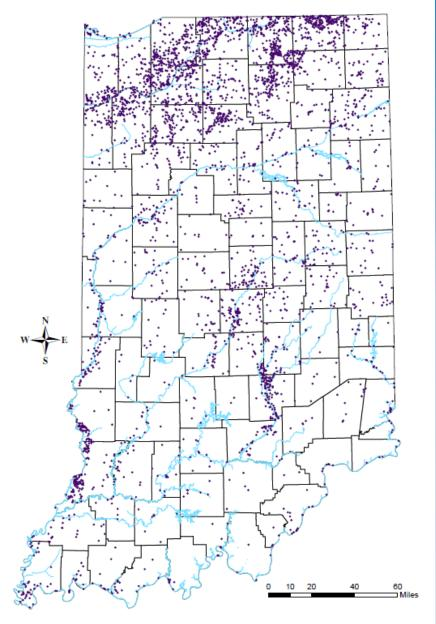
INDIANA DEPARTMENT OF NATURAL RESOURCES

Indiana Code 14-25-7-15: SWWF Registration and Water Use Reporting

IC 14-25-7: Water Resources Management Act

- Enacted in 1983
- Requires registration of all SWWF (gw & sw)
- Facility defined as greater than 100,000 gpd capability
- Capability is aggregate of all wells & intakes
- Annual water use reporting
- Approximately 4050 SWWFs currently registered

Location of Significant Water Withdrawal Facilities in Indiana



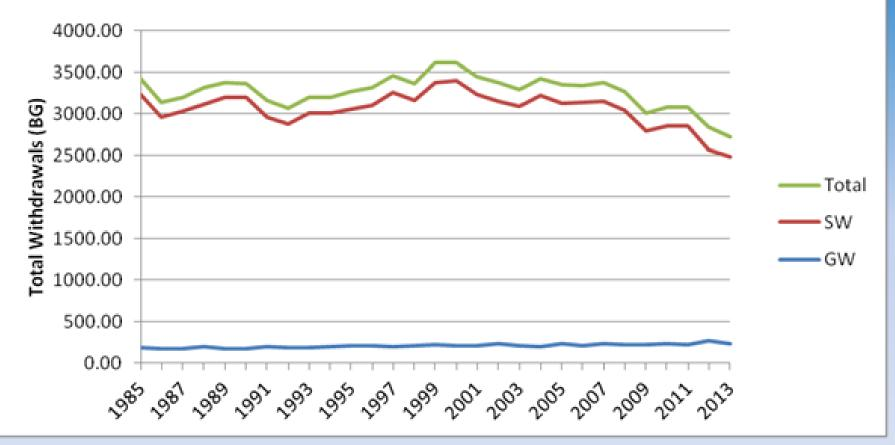
2014 Indiana Registered SWWFs

Water Use Code	Number of Facilities	Number of Wells	Number of Intakes
EP	105	266	112
IN	381	704	288
IR	2636	3580	829
MI	144	246	56
PS	721	2205	70
RU	63	167	14
TOTAL	4050	7168	1369

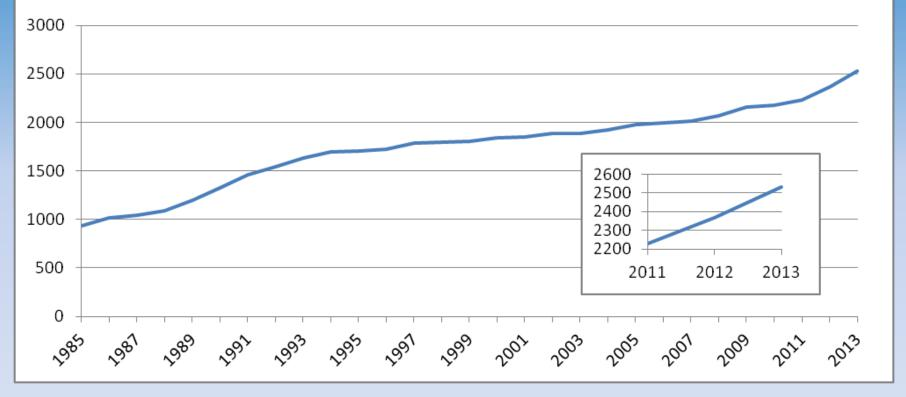
SWWF Water Use Reporting

	Withdrawals (BG)	Capacity (MGD)	Withdrawals vs Capacity	Total Number
Surface Intakes	2488	17355	39.3%	1374
Wells	232	5758	11.0%	7020
TOTAL	2720	23113	32.2%	8394
Facilities				3953

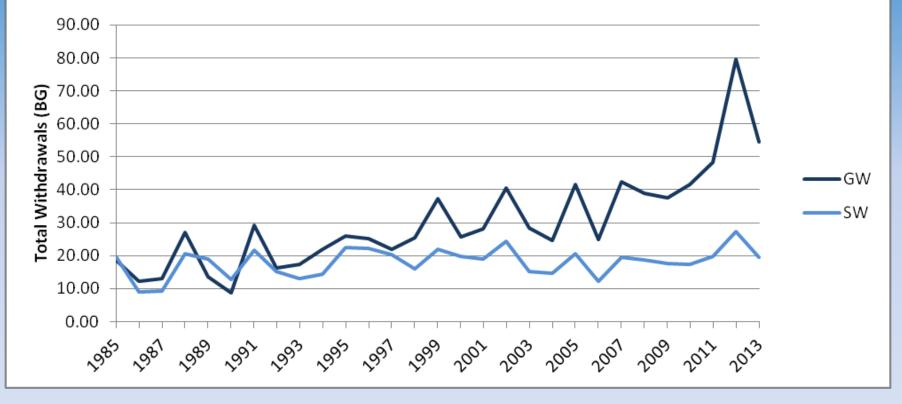
Total Annual Withdrawals 1985-2013



Registered Significant Water Withdrawal Irrigation Facilities in Indiana 1985-2013



Annual Ground and Surface Water Withdrawals for Irrigation Facilities in Indiana 1985-2013



Division of Water Webpage

筩 DNR HOME

WATER

About Us

Contact Us

Community Assistance & Information

Dams & Levees

Ground Water / Wells

Lake Michigan

Regulatory Permit Programs and Related Information

Publications

Statutes & Rules

Surface Water

Water Availability / Use / Rights

Forms

Site Information

Related Links



Featured Topics



NEW! Division of Water is going green! In order to receive a reply from us, please add **water_inquiry@dnr.IN.gov** to your safe contact list. Please note that the

🗵 Online Services

- File a Water Permit
- Search Existing Water Permits

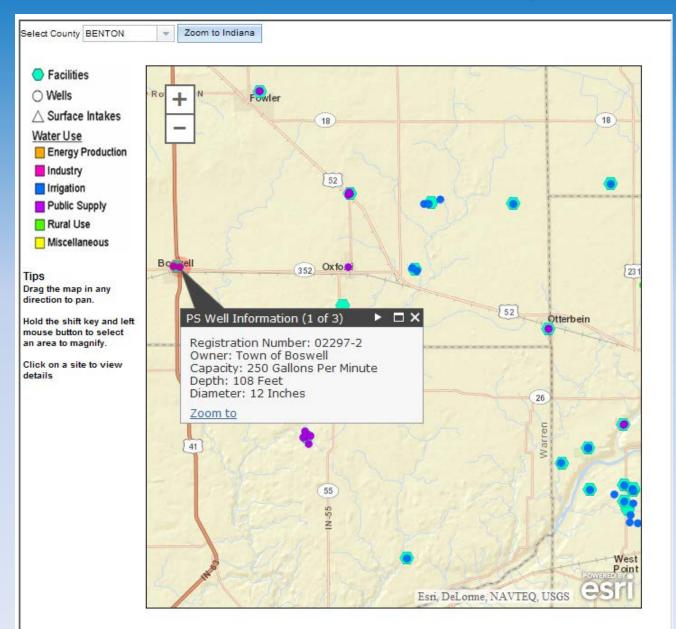
Expand / Collaps

- Search Water Well Records
- Is Your Property in a Floodplain?
 MORE ONLINE SERVICES »
 SUBSCRIBER CENTER »



- 1. Where can I get an Indiana Map (aerial, highway..)
- 2. How do I know if I am in a floodplain?
- How can I find out when new maps will become available for my community? How can I get more information?
- 4. What is the Indiana Floodplain Mapping Initiative?
- How do I obtain Hunting or Fishing License (License or Record)?
- 6 Campeite recervations

SWWF Location Map



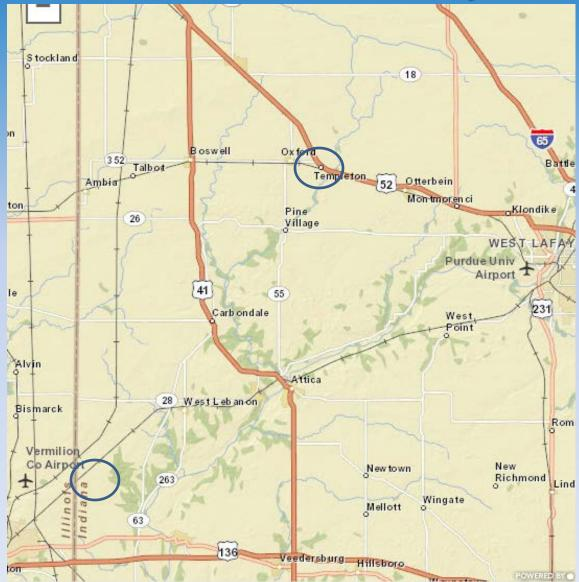
Indiana Code 14-25-4: Water Rights: Emergency Regulation



Indiana Code 14-25-4

- Provides for "Timely and Reasonable Compensation" to owners of domestic wells affected by high capacity ground-water pumpage
- Provides for restrictions on high capacity ground-water pumpage under certain conditions

2013 Water Rights Issues in Benton and Warren County Area

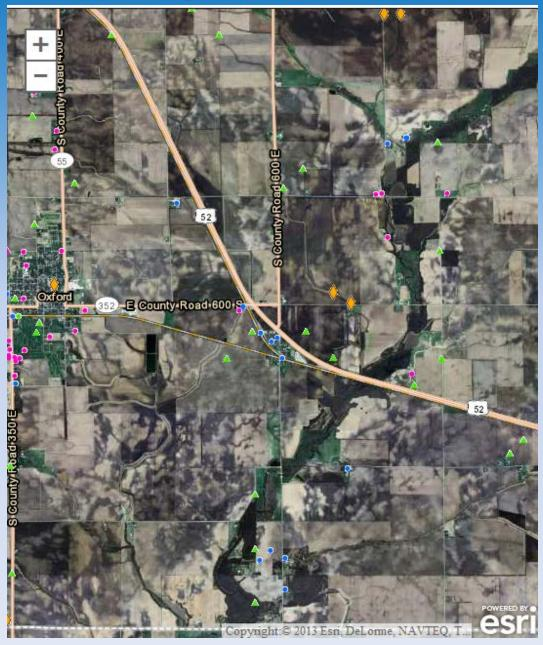


Benton & Warren Counties: 2013 GW Level Documentations and Reported Well Failures

•Benton Co.- Over 130 Requests for Water Level Documentation (Templeton, Goodland, Fowler, Oxford, Otterbein, Ambia); <u>34 Well Failures Reported (invoices</u> <u>received)</u>

• Warren Co.-_Approximately 65 Water Levels Documented (Attica, Hedrick, State Line City, Williamsport); <u>26 Well</u> <u>Failures Reported (invoices received)</u>

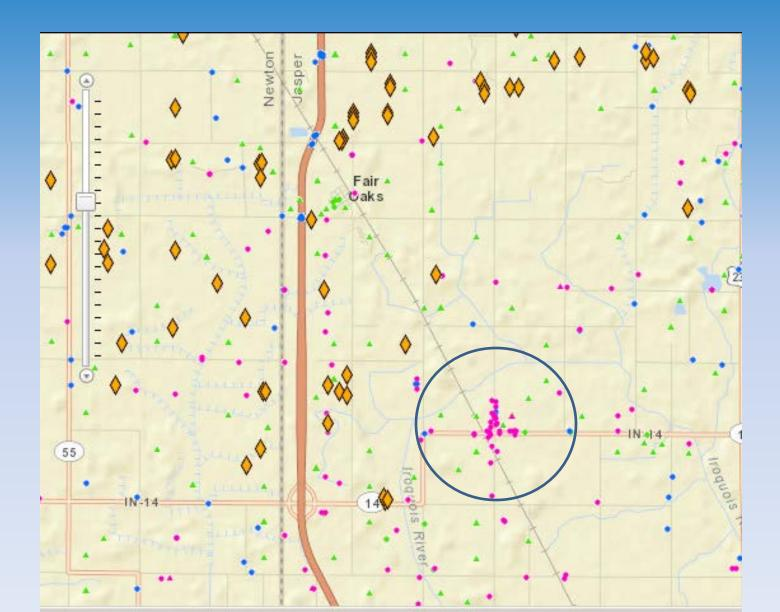
Town of Templeton; Benton County

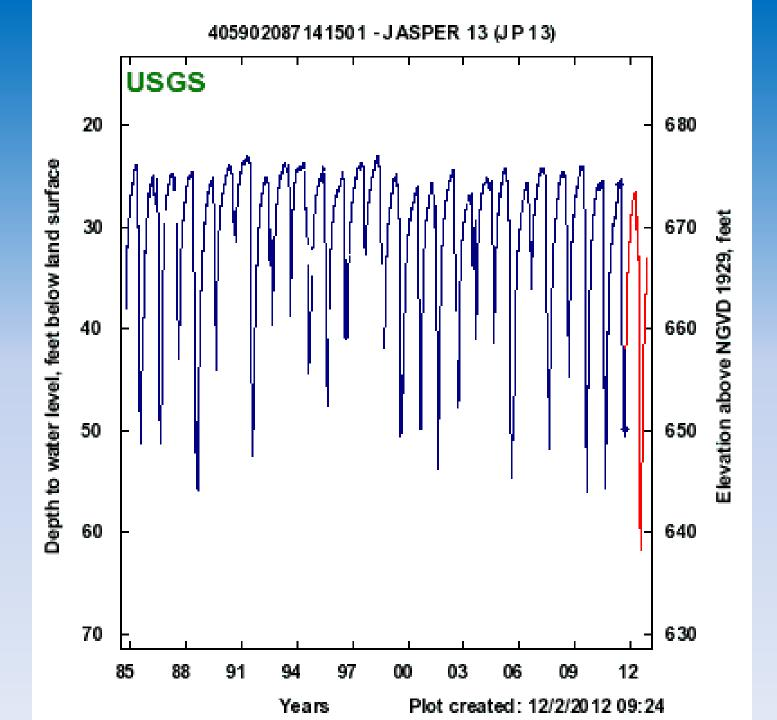


Templeton Ground Water Network; Benton County



Town of Parr; Jasper Co.





Approximately 100 Water Rights Investigations Conducted Annually

Most Resolved Without Invoking Provisions Of IC 14-25-4



IC 14-25-15: Indiana's Implementation of Great Lakes_St. Lawrence River Basin Water Resources Compact



Water Withdrawal Thresholds under Rule 312 IAC 6.2 (Final Rule Effective 9/3/2014)

Permit Required for:

•Withdrawals greater than 5 MGD (90 day ave.) from Lake Michigan

• Withdrawals greater than 1 MGD (90 day ave.) from other ground water or surface water source

•Withdrawals greater than 100,000 GPD from a Salmonid Stream

IDNR, Division of Water Great Lakes Compact Webpage at: http://www.in.gov/dnr/water/5216.htm

Protecting the Great Lakes

Great Lakes-St. Lawrence River Basin Water Resources Compact

DNR DIVISION OF WATER Water Rights & Use Section

Phone (317) 232-4160 Toll Free (877) 928-3755

> Mark Basch <u>mbasch@dnr.in.gov</u> Monique Riggs <u>mriggs@dnr.in.gov</u> Allison Mann almann@dnr.in.gov



