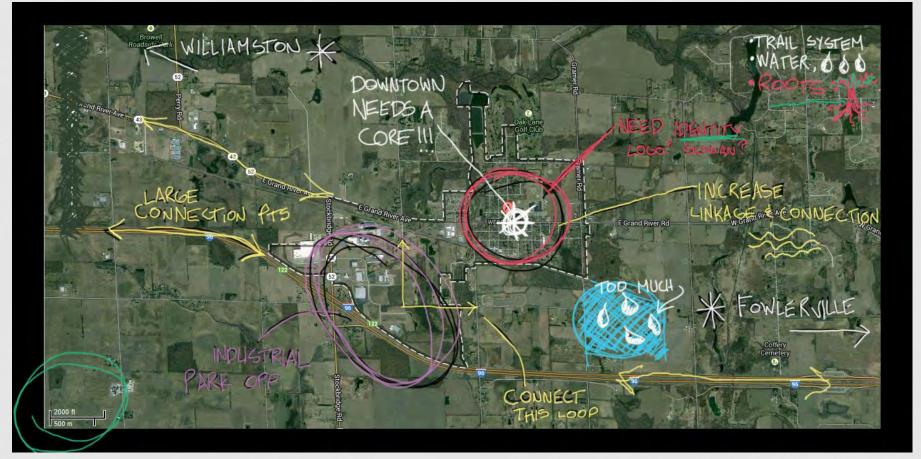
# WEBBERVILLE DISCOVER NEW ROOTS

Emily Prieskorn Marlena Smith Katie Ling

# Inventory and Analysis

What is Webberville?



# Inventory and Analysis

- What is Webberville?
- What could enhance the village?
- What could Webberville become?

#### From Top:

- School and Church Inventory
- School and Church Analysis
- Neighborhood Inventory
- Neighborhood Analysis

Not to Scale










# Inventory and Analysis

Goals and Objectives: Discover New Roots

- Connectivity
- Community focal point
- Echo and preserve historic character
- Pedestrian and bicycle focus
- Green space
- Attract visitors
- Stimulate economic growth



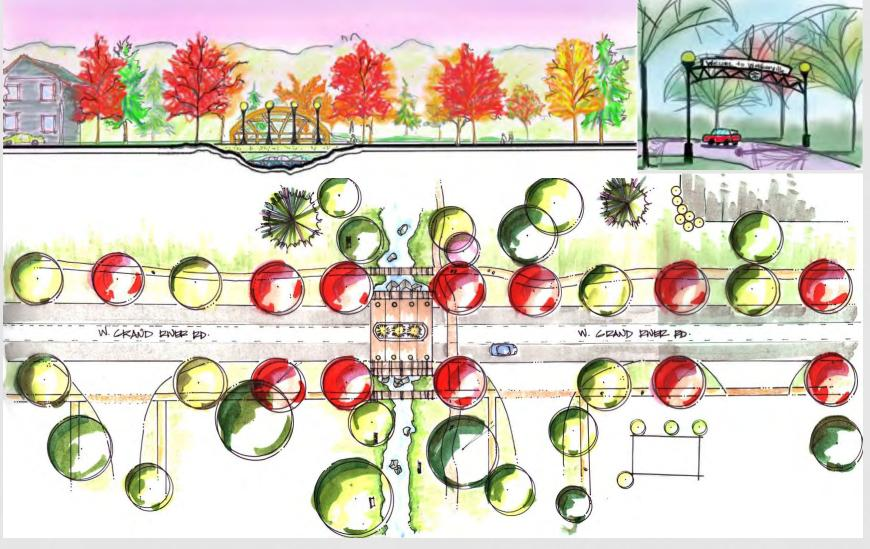
Top Left: Play Equipment Top Right: Streetscape

Bottom: Outdoor Movie

# Master Plan

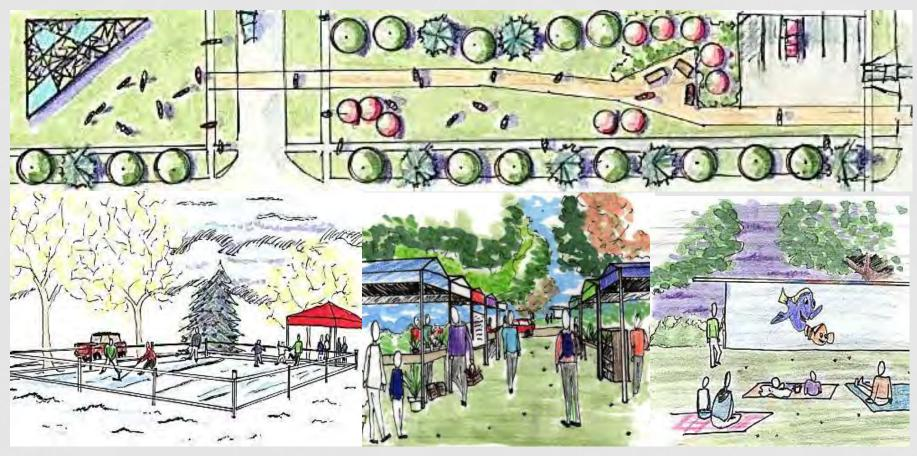


# Gateway bridge/Grand Entrance



Top Left: Bridge Section in Fall Top Right: Gateway Arch Bottom: Plan View Bridge, Not to Scale


# Pavilion and Event Space



Top: Plan View Pavilion. Not to Scale Bottom Left: Ice Rink Bottom Center: Farmer's Market Bottom Right: Outdoor Movie

#### Benefactor's Ribbon





Left: Benefactor Ribbon

pathway

Right: Brick Paver detail

# Streetscapes and Transportation

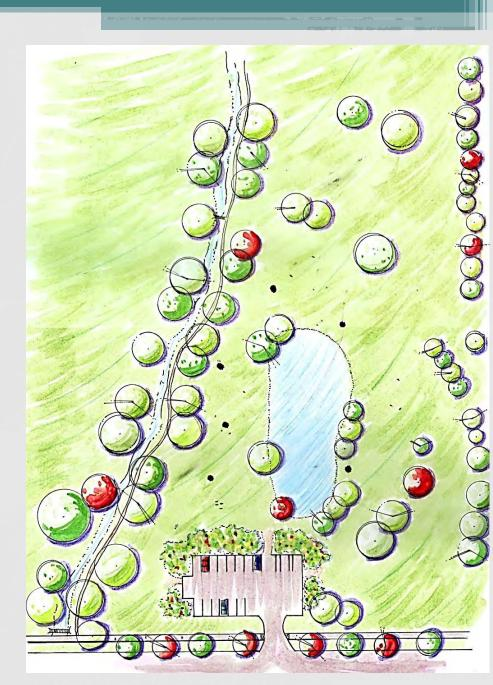


# Cherry Street Park




Above: Cherry Street Park Character Sketch

Right: Cherry Street Park Plan view.



### Gazebo Park





Gazebo Park Plan View. Right: Gazebo Character Sketch

#### Tot Lot Art Park





Left: Tot Lot Plan View.

Not to Scale

Right: Steve Tobin Sculpture, the inspiration for the play equipment (photo credit googleimage

### Rain Gardens and Bioswales



THE WITH SOCK

UNDERDRAIN GRAVEL

typical sidewalk

Right: Educational signage

# Welcome to Webberville

Discover New Roots